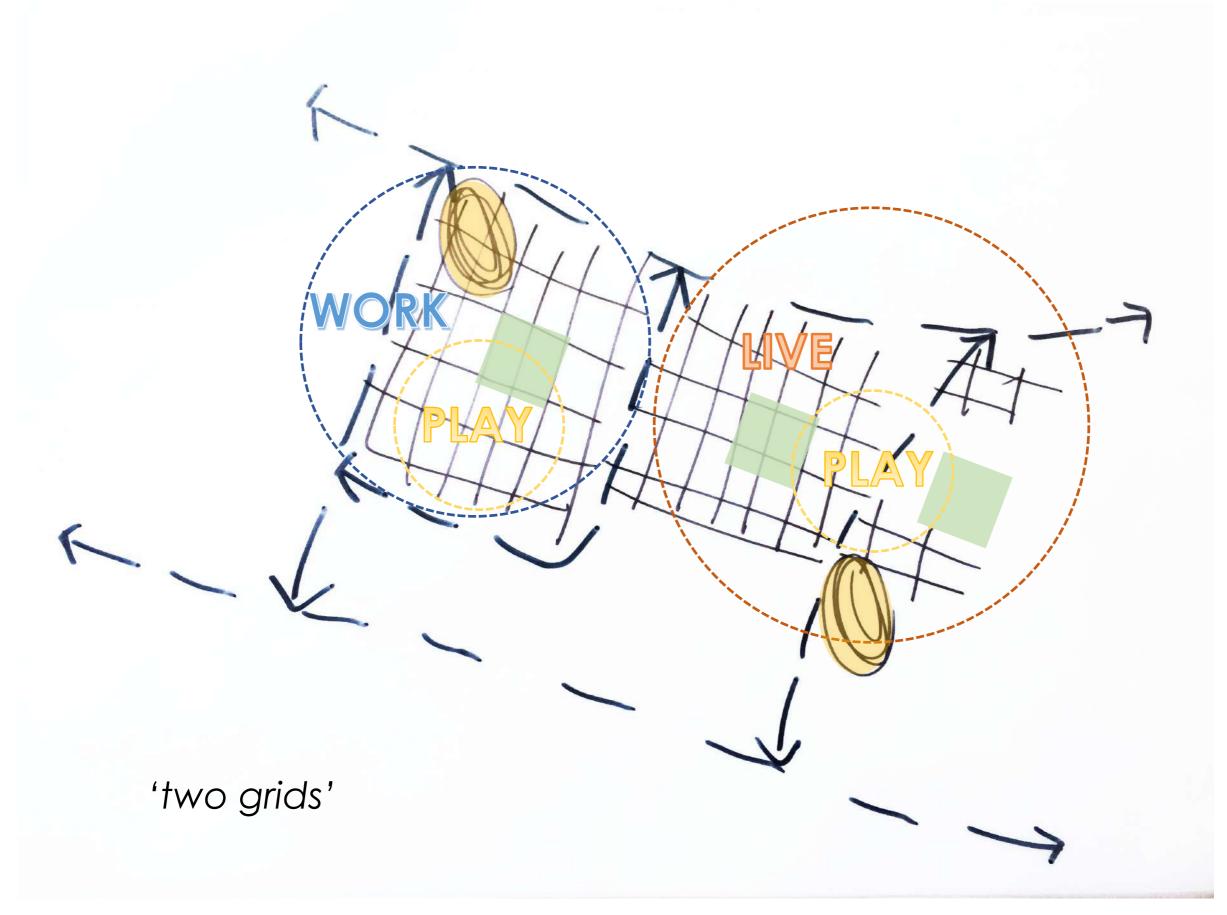
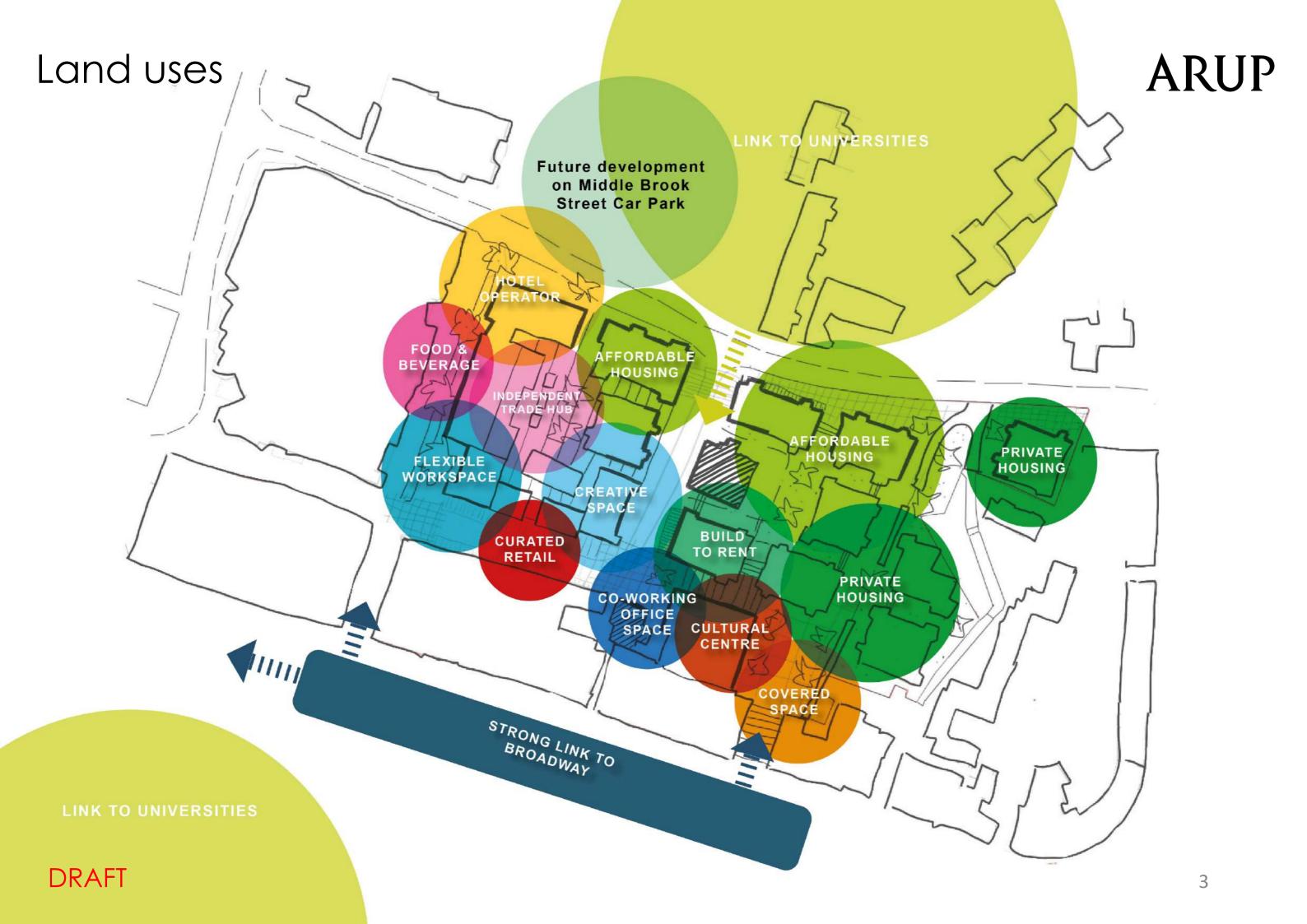
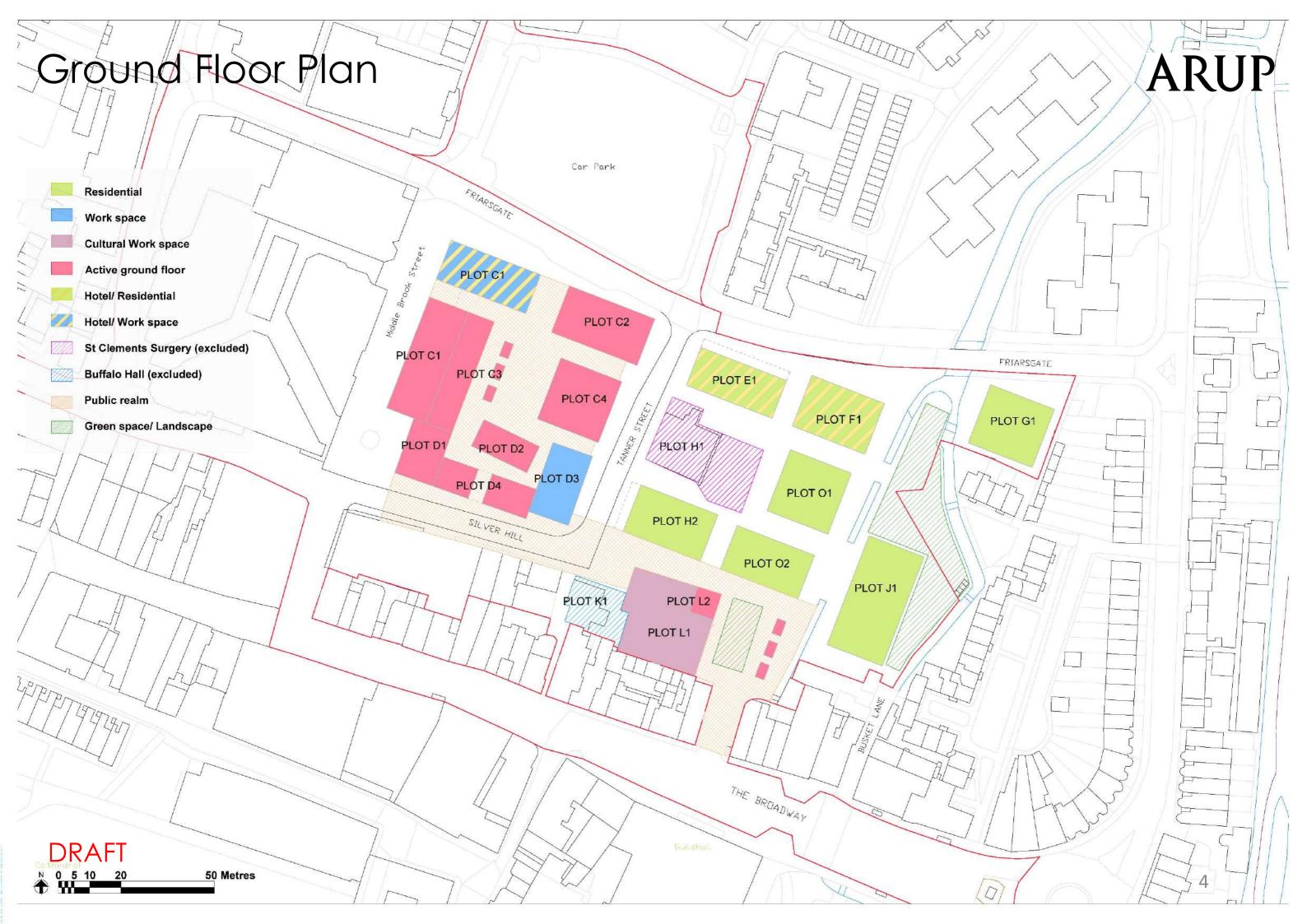




Concept diagram







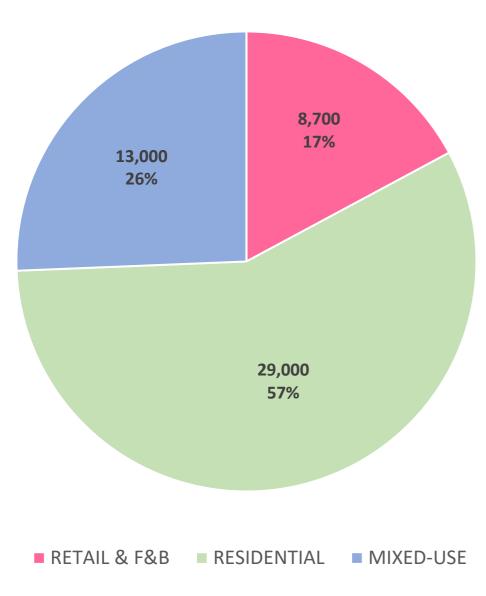




Development Framework Quantum



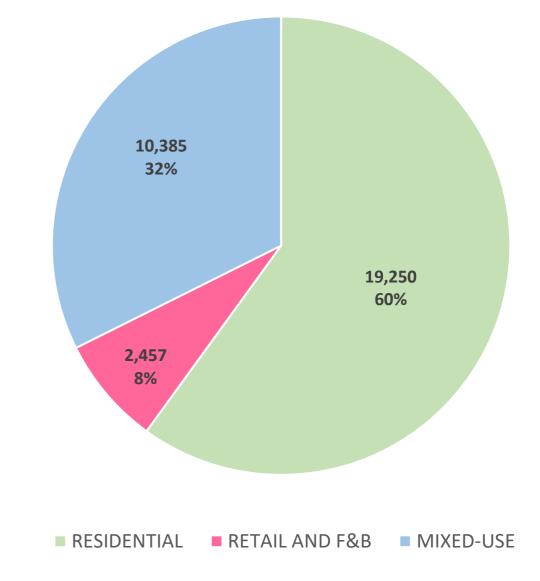
*Mixed-use consists of leisure, culture, hotel AND commercial/office use



SPD QUANTUM

*TOTAL (GEA) <u>50,700SQM</u>

*This is the upper range of the suggested quantum of development outlined in the SPD



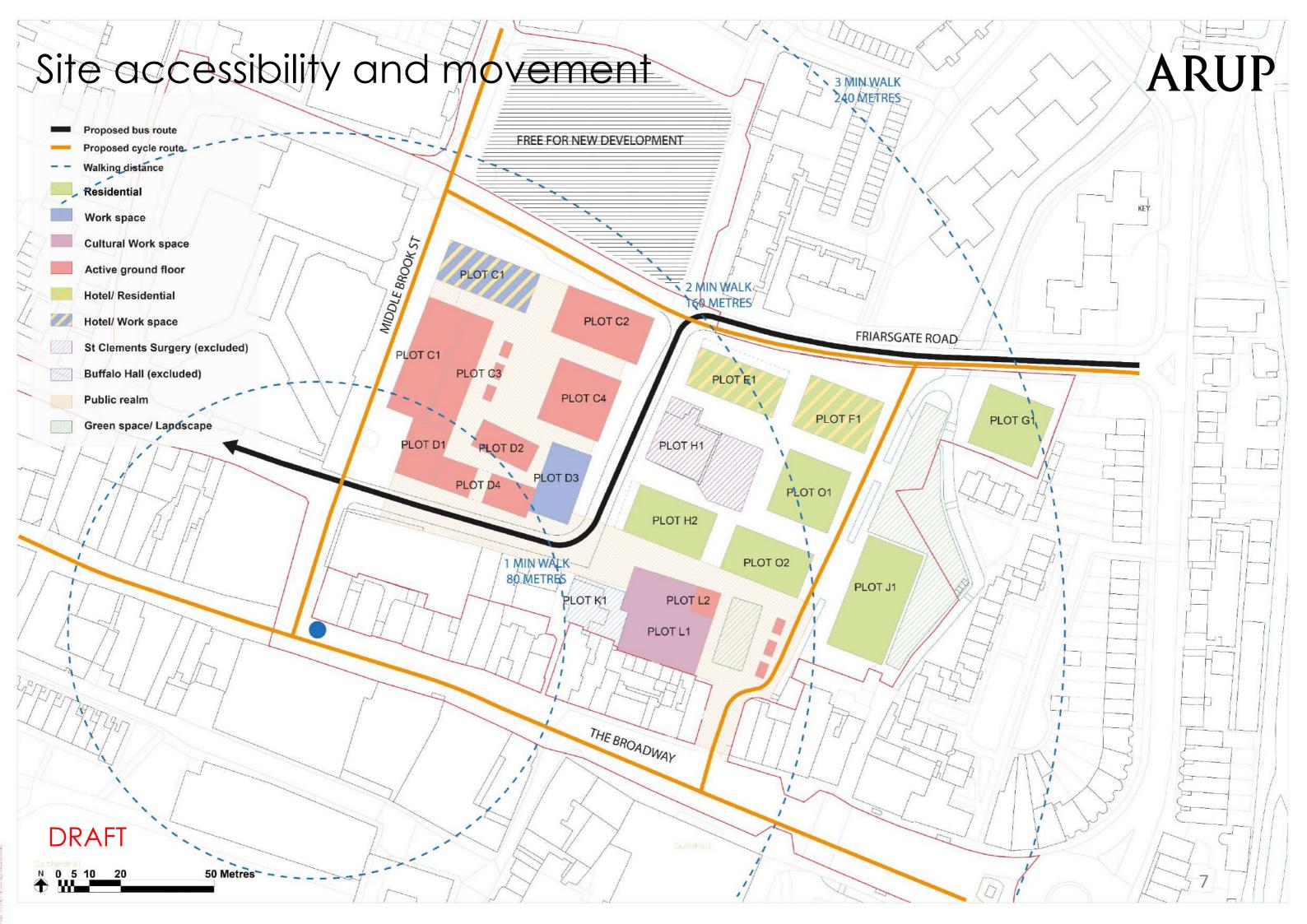
PREVIOUS FRAMEWORK

Total area (GEA) 32,167 SQM

<u>WITH KINGS WALK</u>

DEMOLOSHED

Total area (GEA) 32,091 SQM



Proposed bus route















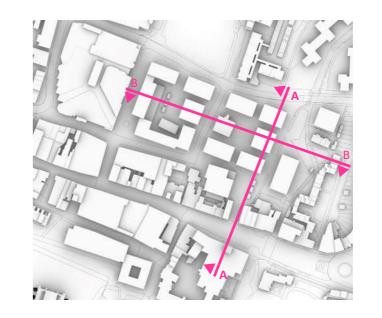
ARUP

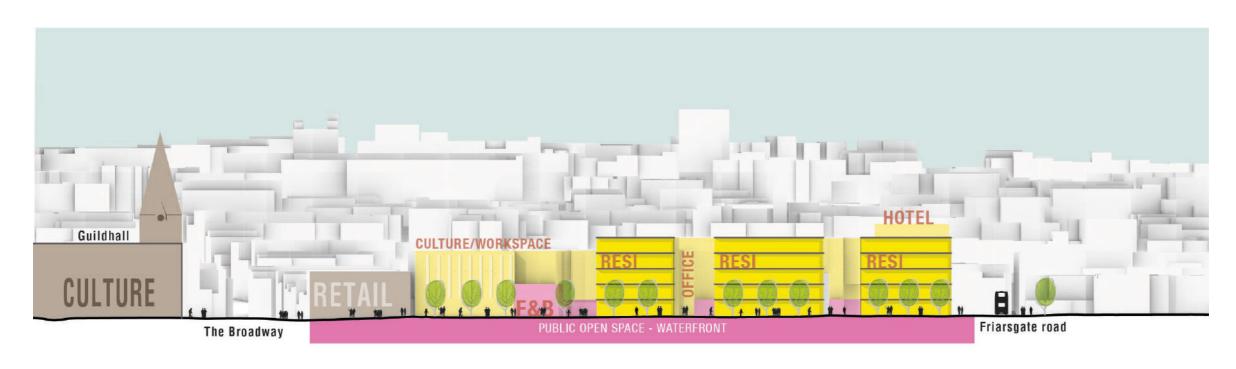
Public Realm Strategy

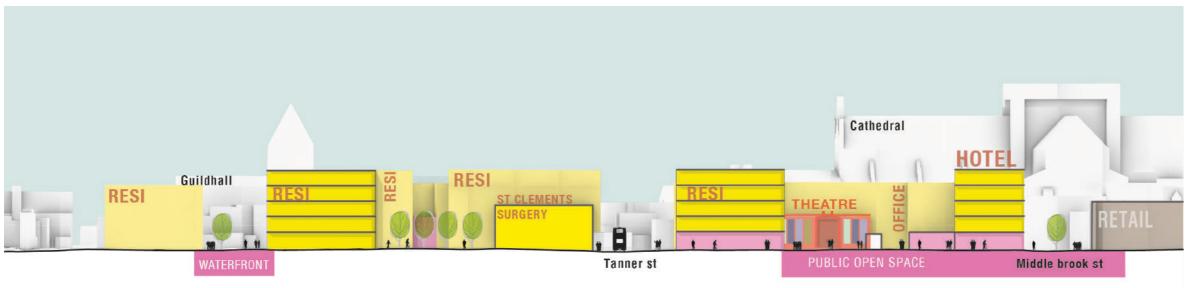


Sections









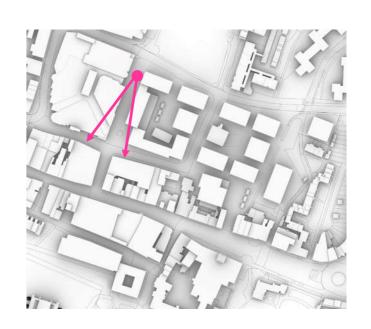


View A

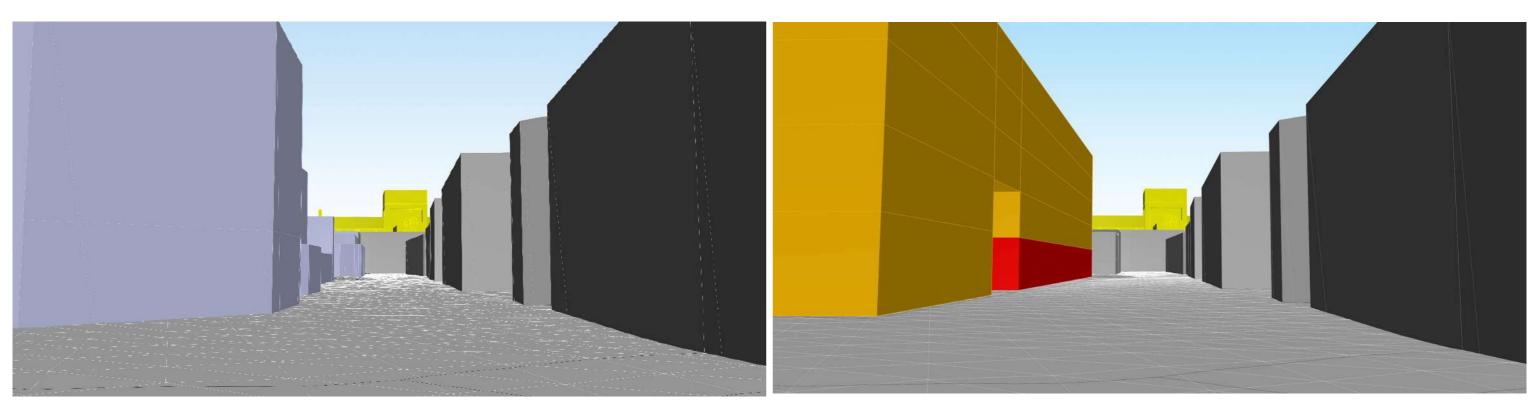
ARUP

- Along Middle brook street





OS licence 100019531



Existing Proposed

View B


ARUP

- From existing bus station





OS licence 100019531



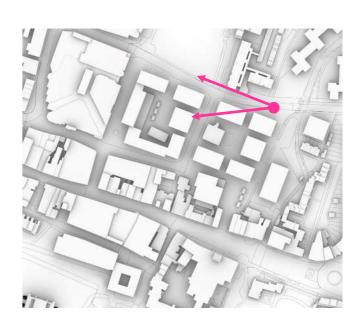
Existing Proposed

View C

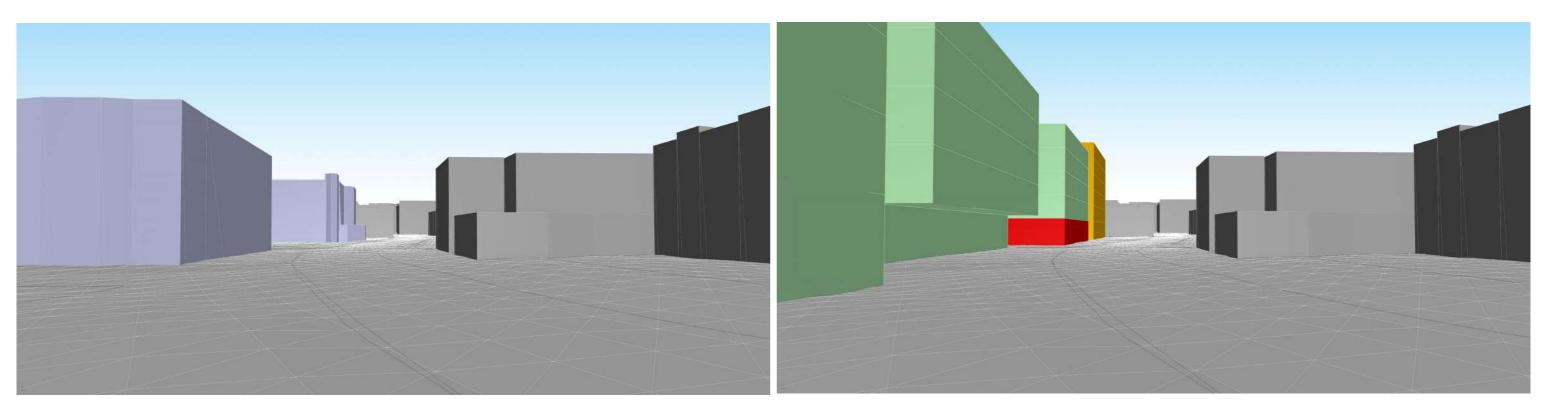
ARUP

- Friarsgate road





OS licence 100019531



Existing Proposed

View D

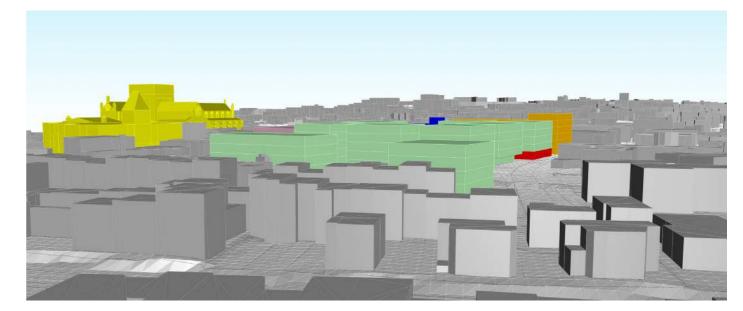
ARUP

- From Joyce Gardens



OS licence 100019531





Datum heights within the CWR area

Datum heights within Winchester

Trees

Existing

Proposed



Building Typologies

ARUP

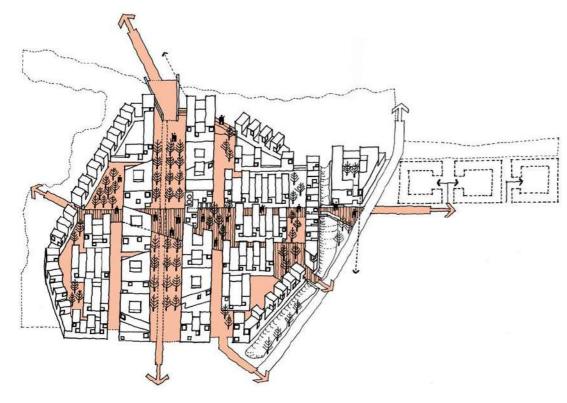


- Improved setting to King Alfred Statue
- Bus movement restricted to turning at Busket Lane
- 3 Broadway transformed to a key public space
- 4 Woolstapler's Hall
- Shared surface and opened waterway along Riverside Walk
- 6 New and improved crossings
- Site available for new development
- The Brooks Shopping Centre
- Improved public realm and view of Cathedral along Middle Brook Street
- Retained and refurbished Antiques Market
- 11 Tanner Street Shared surface
- Bus service and active ground floor along silver Hill
- 13 Public space with view to Guildhall



DRAFT

Architecture

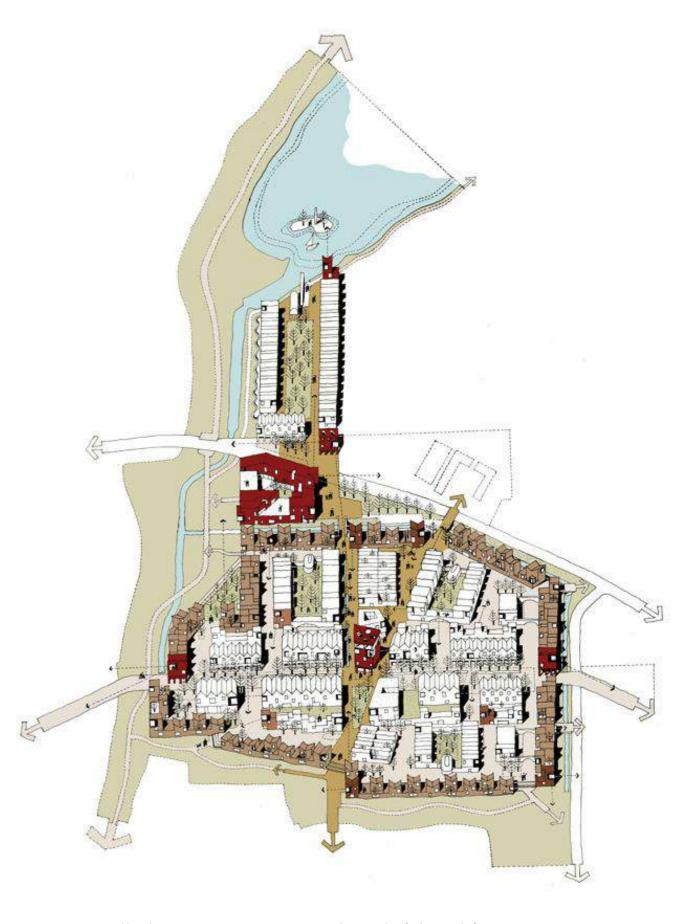


Northstowe New Town - Cambridgeshire









Northstowe New Town - Cambridgeshire

Bus canopies









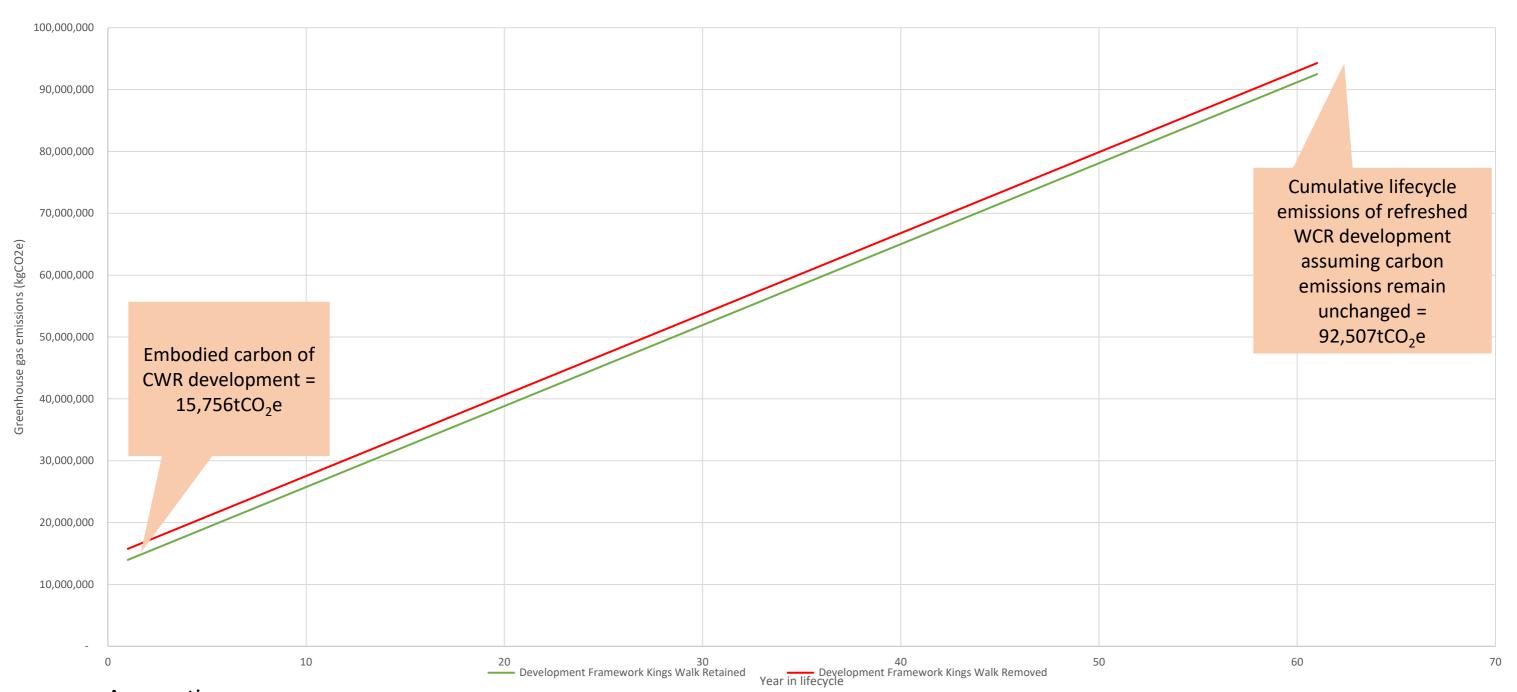








Lifecycle greenhouse gas emissions of Winchester regeneration options 'Carbon as usual'

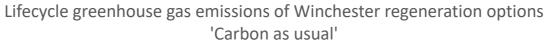


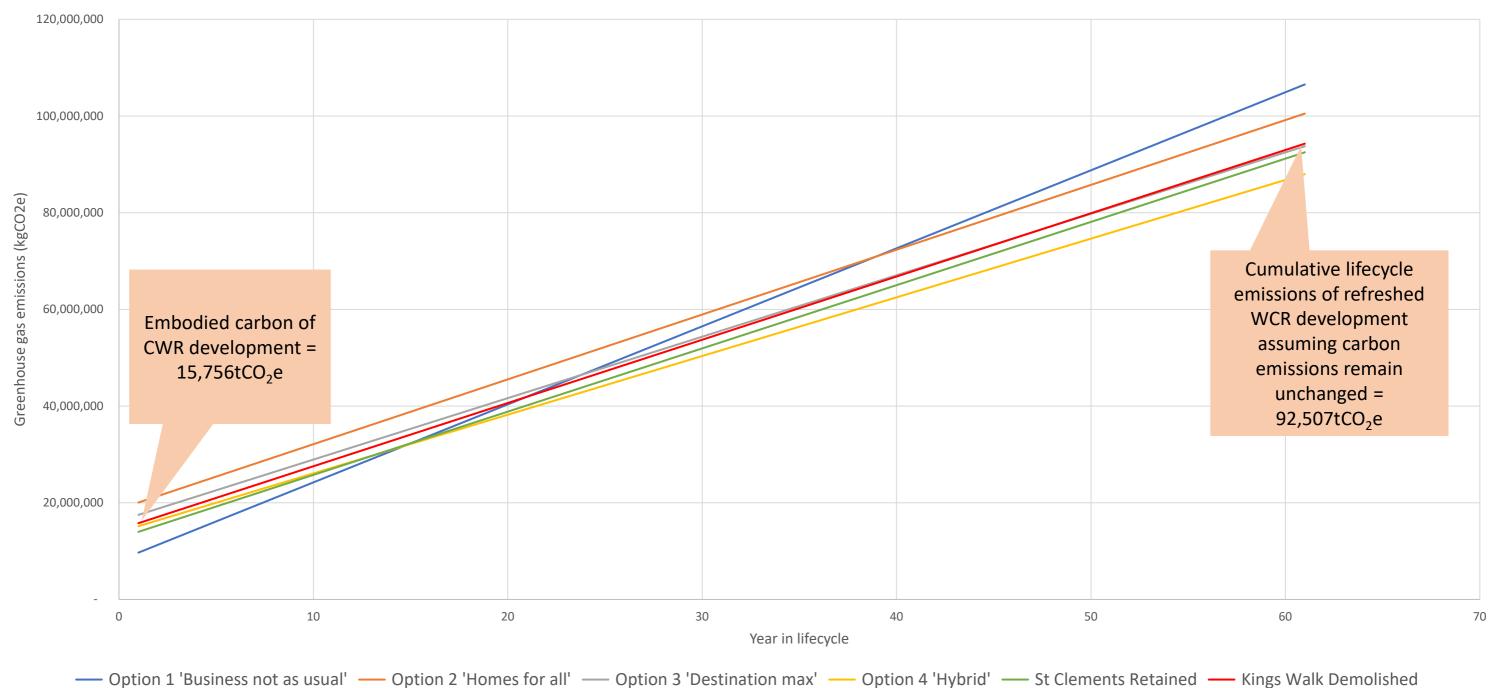
Assumptions:

- Energy intensity of different building/space types is extracted from BEIS building energy efficiency survey (BEES)
- Embodied carbon of construction associated with new and retrofit buildings extracted from Arup project embodied carbon calculator (PECC)
- Carbon emissions associated with demolition extracted from RICS whole life carbon assessment for the built environment

DRAFT







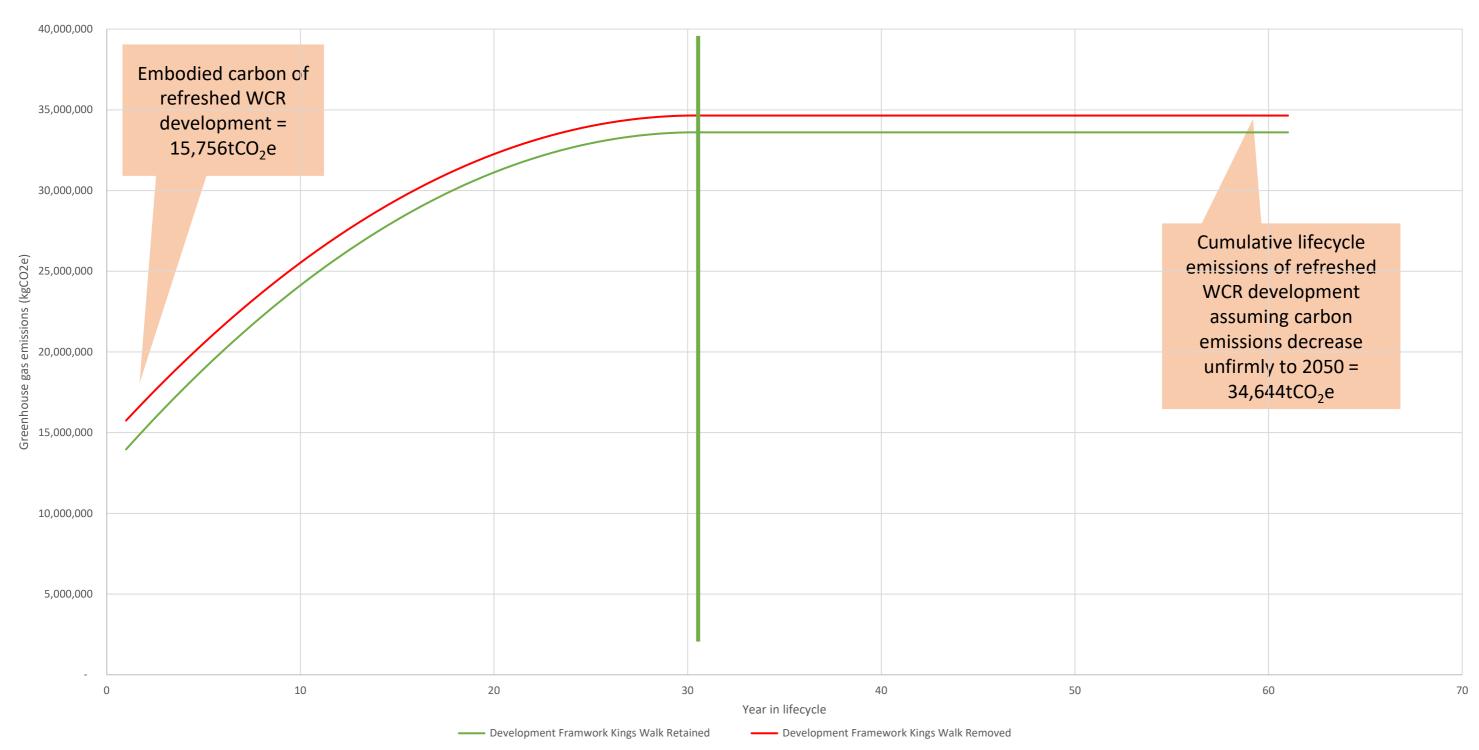
Assumptions:

- Energy intensity of different building/space types is extracted from BEIS building energy efficiency survey (BEES)
- Embodied carbon of construction associated with new and retrofit buildings extracted from Arup project embodied carbon calculator (PECC)
- Carbon emissions associated with demolition extracted from RICS whole life carbon assessment for the built environment

DRAFT



Lifecycle greenhouse gas emissions of Winchester regeneration options 'Net Zero 2050'

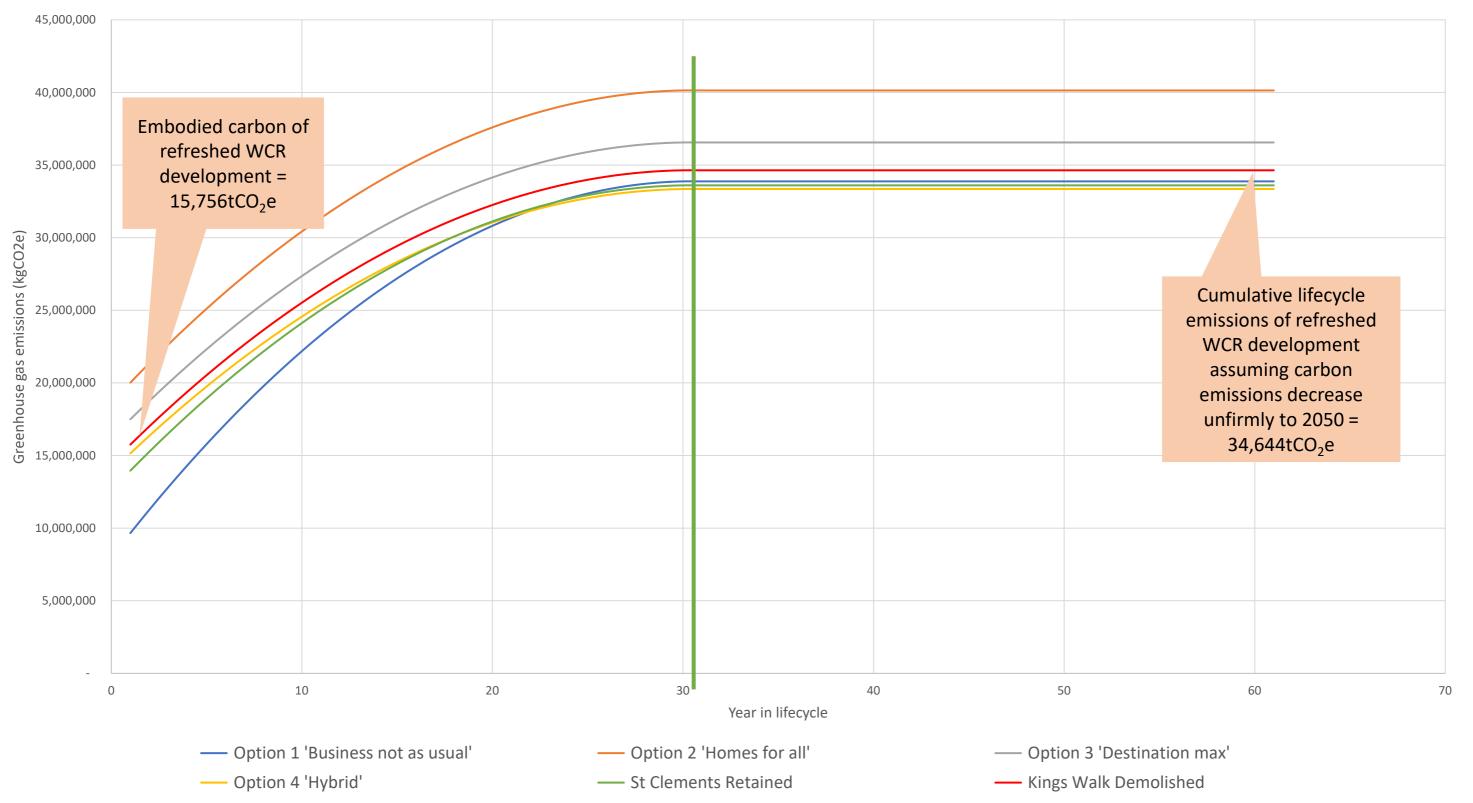


Assumptions:

• Carbon emissions associated with electric and non-electric fuel sources decrease uniformly to zero between now and 2030



Lifecycle greenhouse gas emissions of Winchester regeneration options 'Net Zero 2050'



Assumptions:

• Carbon emissions associated with electric and non-electric fuel sources decrease uniformly to zero between now and 2030